USNO Station Report

Demetrios Matsakis

Jim Brad

Observatory of Paris

September 10-11, 2006

The Operations Team

Jim Brad Angela McKinley Alan Smith Lee Breakiron Mark Bergman (new) John Hirschauer (new) + 1 more (vacancy)

The Indispensable Part-timers

- Bill Klepczynski
- Blair Fonville
- Wendy King
- Rest of USNO Time Service

Issues Being Addressed

- Use of carrier-phase GPS for low-cost calibration sanity checks
 - Breakiron et al: 1 ns RMS repeatability for TWSTT
 - Saves expense of semi-annual calibration
- Diurnal Elimination
 - Diurnals between USNO and AMC > 1 ns
 - Amplitude may be related to fiber connections from modem to antenna
 - Also to temperature

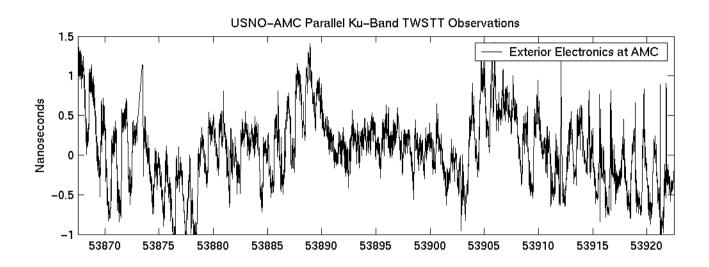
What we hope to do next year

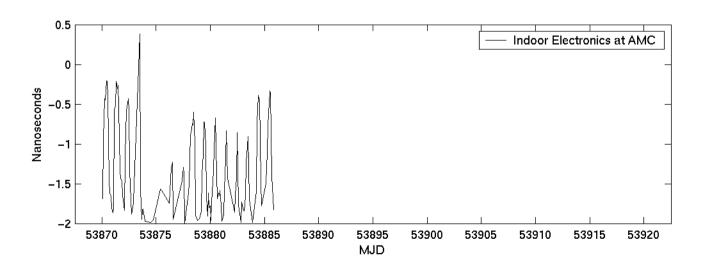
- Set up station in Hawaii
 - Enable NICT-TL-USNO observations
 - Site visits, negotiations ongoing
- Test two Timetech Satsims
 - delivered last year
- Still in our dreams
 - High-bandwidth experimentation
 - Carrier-phase TWSTFT

Issues With TWSTFT

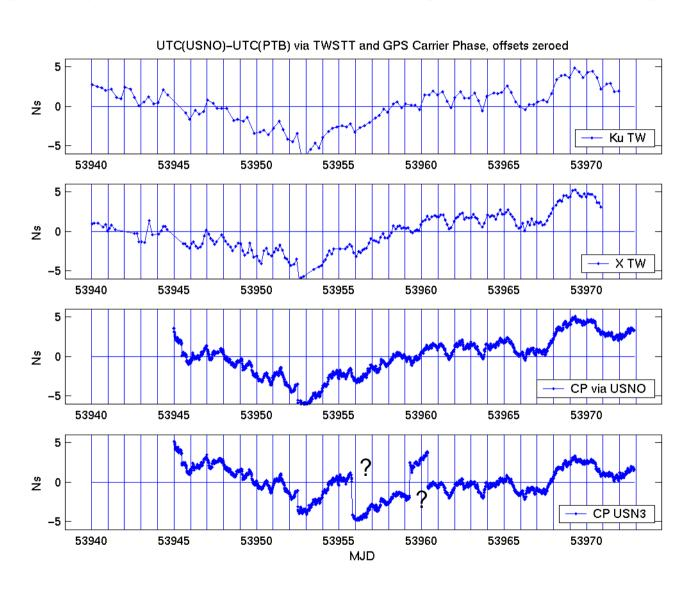
- Budgets are shrinking
- But diurnals are not
 - They can be stronger in summer
 - Temperature extremes larger there
 - Got worse with this hot summer
 - Implies a limit to calibration accuracy
 - And they often show other dependencies
 - Cross-talk
 - Cable multipath
 - ?
 - They are sometimes a property of the link
 - Need masers to see them
 - Other times a property of the site equipment
 - Which means they appear on all links for the site

AMC Diurnals

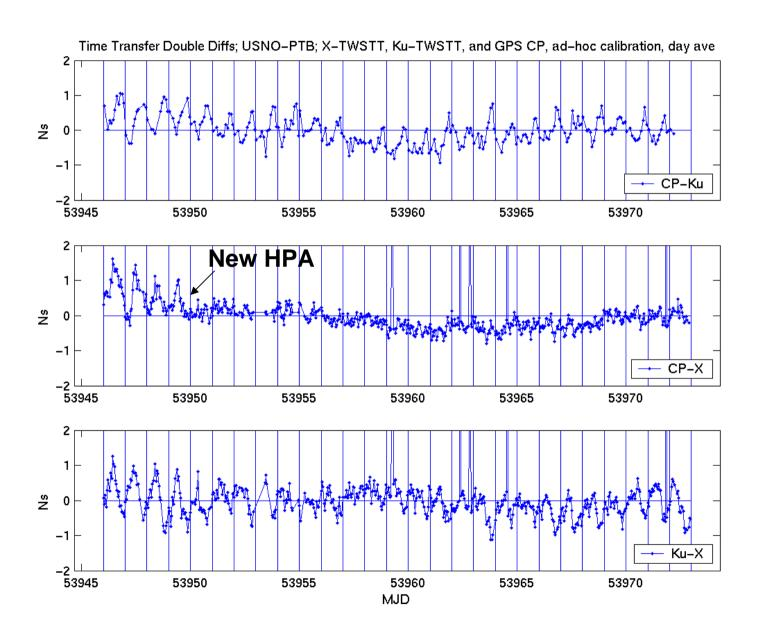




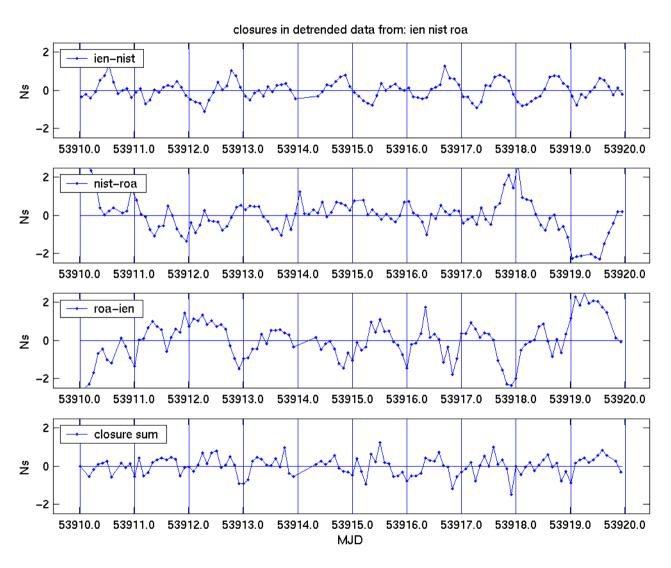
USNO-PTB via TWSTT and GPS



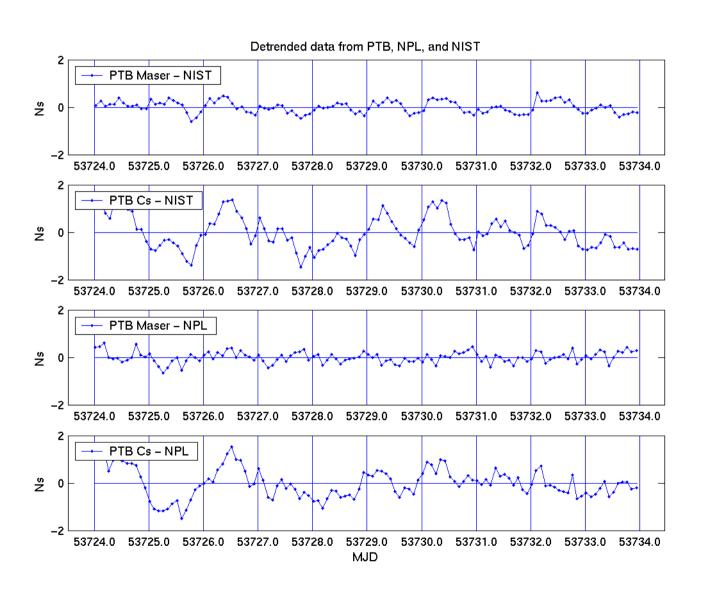
USNO-PTB Double Differences



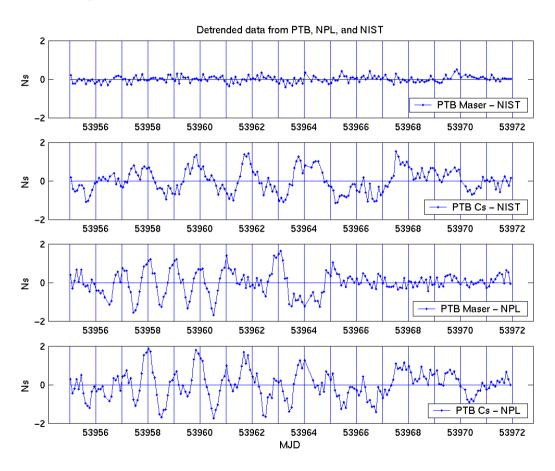
Diurnals may be link-based



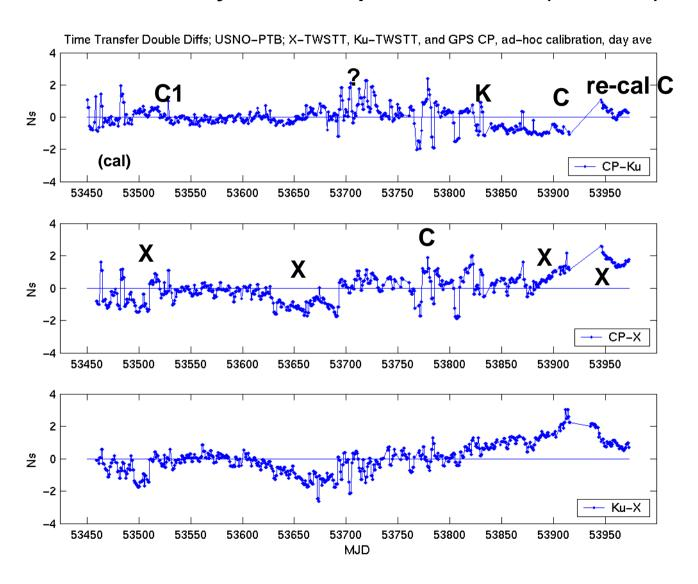
You Often Need a Maser



Good Data Exist



No Hardware is Perfect K,X,C identify technique at fault (C=CP)



Advantages of Carrier Phase GNSS for TAI-Generation

- Low cost
- Trivial to operate hardware
- 20 ps precision @ 5 minutes!
 - Routinely produced as of the last several years
 - Significant improvements with new GPS and Galileo
- Accuracy just as good as TWSTFT
 - But you don't lose calibration with satellite changes
 - Which seem to happen once a year

Drawbacks to Geodetic GNSS

- Data reduction more complex
 - But others will do it for free
 - USNO and IGS
 - JPL/AutoGipsy do it anonymously, on the web
 - Send them a rinex file, get a solution
 - But only for data > 10 days old
 - » But no one has pressured them for real-time
 - You can buy Bernese for \$7,000 (or so)
 - Any computer-savvy mathematician can learn Bernese or GIPSY
 - Rolf Dach will do it, and special runs too, for 35,000 CHF/year
- Day-boundary jumps
 - Subnanosecond
 - Typically less than noise in TWSTFT
 - Understood
 - Due to systematics/noise in GPS code
 - Can be removed by any of several means

Geodetic GNSS Drawbacks (2)

- USNO Ashtechs Z12T's show 1 ns jumps every few months
 - TWSTT does this too, but far less frequently
 - So USNO has ordered 3 geodetic receivers
 - Javad (\$14K)
 - NovAtel (\$8.6K)
 - Septentrico (\$13.4K)
 - Jerzey Nawrocki makes a good one too (TST)
- Receivers should be in environmental chambers
 - But we'd like to do that with TWSTFT hardware too
 - Conventional cabling can cause diurnals
 - Lo-tempco cabling is relatively inexpensive
 - Low-tempco GPS antennas exist
 - Ours cost \$4,000

Action/Conclusion

- USNO and some BIPM staff have prepared resolution to CCTF, recommending:
 - BIPM to develop carrier phase GNSS
 - Analyze data
 - Reduce data
 - Prepare to use in Circular T
- AIUB funding proposal should be accepted
 - \$15 CHF/year for TAI analysis
- USNO continues to support TWSTFT
 - Recognizes the need to keep technique alive in case GPS and Galileo both disappear