
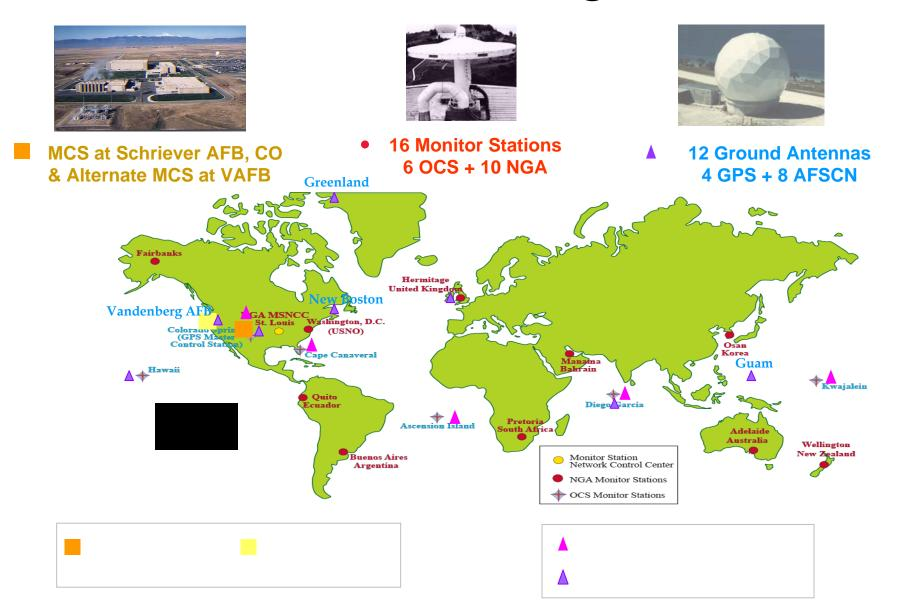
GPS Changes



Demetrios Matsakis Note: All policy viewgraphs from http://www.pnt.gov

GPS Ground Segment



GPS – Serving the World

- Constellation the largest ever 30 Healthy Satellites
 - 12 Block IIA
 - 12 Block IIR
 - 6 Block IIR-M
- Residual Satellites
 3 Block IIA
- Most Recent Launch
 - IIR-20(M) 7th modernized SV
 - Launched 24 Mar 09
 - SVN 49
 - First Transmission of L5, Apr 09
- Next Launches
 - IIR-21(M) Aug 09
 - IIF-1 Late CY09, Early CY10

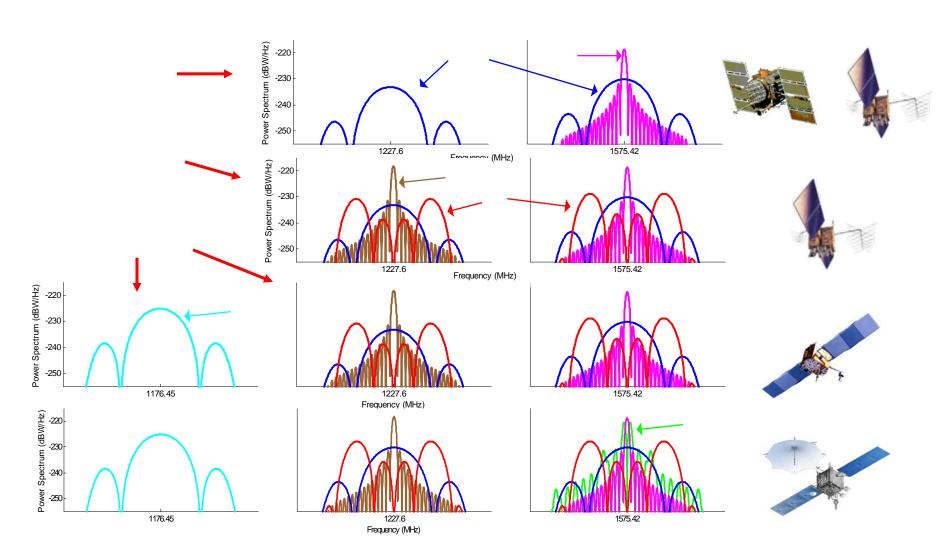


New Civil Signals

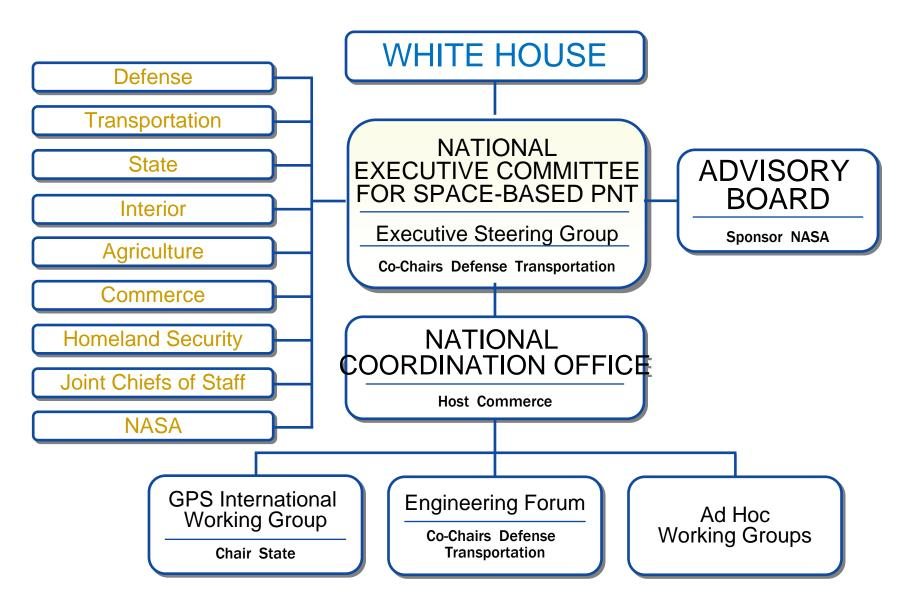
• Second civil signal "L2C"

- Designed to meet commercial needs
- Higher accuracy through ionospheric correction
- 1st launch: Sep 2006 (GPS IIR-M); 24 satellites:
 ~2016
- Third civil signal "L5"
 - Designed to meet demanding requirements for transportation safety-of-life
 - 1st launch: 24 Mar 09 (IIR-20(M)); 24 satellites:
 ~2018
- Fourth civil signal "L1C"
 - Designed with international partners for GNSS interoperability
 - Begins with GPS Block III
 - 1st launch: ~2014; 24 satellites: ~2021

GPS – Spectrum



U.S. National Space-Based PNT Organization Structure



U.S. Space-Based PNT Policy

- Provide GPS and augmentations free of direct user fees on a continuous, worldwide basis
- Provide open, free access to information needed to develop equipment
- Continue to improve performance of GPS and augmentations

- Encourage international development of PNT systems based on GPS
- Seek to ensure international systems are interoperable with civil GPS and augmentations
- Address mutual security concerns with international providers to prevent hostile use

Reformatted from Ray Clore's presentation on www.pnt.gov

GPS III CDD Time Transfer Accuracy Requirement Rationale

- CDD Threshold for dynamic timing user case:
 - 15.1 ns $(2 \sigma) = 15$ ns GPS error combined with 2 ns UTC estimation error*, assuming global average with two satellites failed
- CDD Objective for dynamic timing user case:
 - 4.55 ns $(2 \sigma) = 4.5$ ns GPS error combined with 0.75 ns UTC estimation error, assuming global average with two satellites failed
- CDD Threshold for static timing user case:
 - -2.5/3.0 ns $(2 \sigma) = 1.5$ ns GPS error + 2 ns UTC estimation error (24 hour average)
- CDD Objective for static timing user case:
 - 1.0 ns $(2 \sigma) = 0.5$ ns GPS error + 0.75 UTC estimation error (24 hour average)
- UTC estimation error is defined as GPS Time UTC(USNO)
- CDD = Capability Development Document
- All errors in this viewgraph are 2 σ

Merci beaucoup pour m'écouter

Thank you for listening

New Clock Building



Specifications: Temperature +/- 0.1 C Humidity +/- 3% RH *ALWAYS*

Clock Rooms in New Building

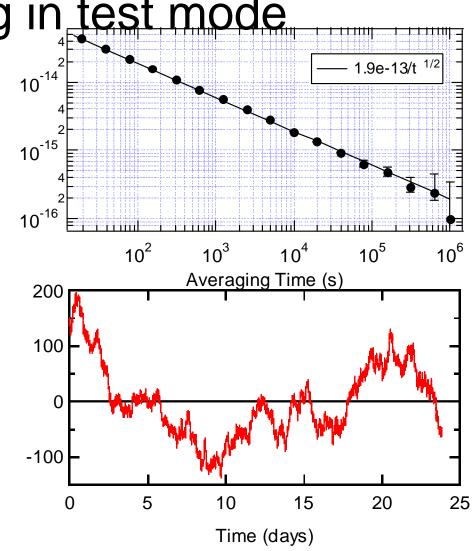


Two Rubidium Fountains operating in test mode



(ps) Allan Deviation

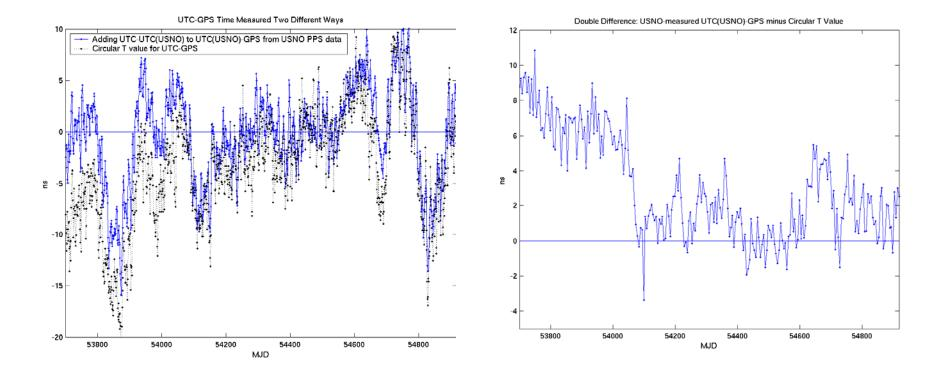




Galileo and GPS/NGA Monitors



Biases Reflected in Circular T



EAL and USNO cesiums

